

### State of Oregon Department of Forestry - Department of Revenue Notification Number: 2013-551-00474 Timber Sale: Roadside Spray 2013 Benton County



Attached is the processed information from the Notification of Operation/Application for Permit signed by Randy Silbernagel representing the Land Owner, and received by Department of Forestry on October 17, 2013. Please review this information and retain for future reference.

### **Notices and Permits**

Notice is given to the State Forester that an operation will be conducted on the lands described herein.

A permit to use fire or operate power driven machinery is issued for the land described herein.

LEGAL NOTICE: The following section provides legal notification of the requirement to submit a written plan before certain portions of this Operation may begin. The requirements are indicated below: A statutory Written Plan is required before operation activities begin near the protected resource(s) listed in the following Unit Information Page(s) or otherwise described to you by the Stewardship Forester (see OAR 629-605-0170(1)). The Written Plan must describe in detail how the resource(s) will be protected during the operation. There is a waiting period for written plans that is separate from the notification waiting period. Contact the Stewardship Forester shown on the following Unit Information Page(s) for more information on Written Plans and waiting periods. A portion or all of your operation may be eligible for a waiver of the statutory written plan requirement. Use the 'Resource Description' information provided on the following unit page(s) n conjunction with Technical Note #10 to determine your eligiblity. Go to the following link or contact your stewardship forester for more information: http://www.oregon.gov/odf/PRIVATE_FORESTS/docs/20130816 _Technote_Flowchart_Final.pdf	Notification 15 Day Waiting Period:   This Operation is subject to the 15 day Waiting Period.   Operator:   Washburn Contract Services, Inc.   P. O. Box 760   Dallas, OR 97338   Fire Contact:   Andy Heuberger   (503) 859-2121   Land Owner:   Randy Silbernagel   Freres Timber, Inc.   PO Box 276   Lyons, OR 97358   (503) 859-2121   Timber Owner:
District: West Oregon Diffice: Philomath Unit County: Benton	

(Subscriber Copy)

**Doug Decker, State Forester** Michael Totey, **District Forester** 

# Unit Information - Notification: 201355100474

Unit 1 of i Start: 11/01/13 End: 12/31/13 Status: Open Stewardship Forester: Bill Mahr

### Priorities: Fire: Low FPA: Medium

### Statutory Written Plan Required.

				ł	NE		NW				sw				SE				Government	Tax Lo	t Reg
Тwp	Rge	Sec	NE	NW	SW	SE	NE	NW	SW	SE	NE	NW	SW	SE	NE	NW	SW	SE	Lot Number	No.	Use
15S	07W	1			•			~	•	•		•	~	~		~	~	<b>~</b>	]	n naga taka na sasa awa T	WO1
15S	07W	9			~		~												1		WO1
15S	07W	11	•												$\Box$			I.			WO1
Α	ctivity	/			Me	thod				Acre	s	F	eet		MB	F	Co	omme	ent		
	Herbio icatior				Grou	nd				0.00		200	00		0		XR	T II, E	Forestry Garlor Element 4, Op n: MSO, Surfa	ensight;	ccord
Reso	ource	Nam	е										Res	ourc	e De	escri	otion				
Willia	/illiams Crk, Coleman Crk & Tribs							Williams Crk, Coleman Crk & Tribs: Large Type F, Medium Type F													
Willia	ams C	Crk, Coleman Crk & Tribs							Small Type F, Small Non-Fish Stream(s), Small Unknown												

Subscribers: Northwest Hardwoods, Ore. Dept. of Forestry, Philomath Unit, Mid Coast Fish District, ODF&W, Oregon Dept. of Fish & Wildlife, Paul R Lorenz, U. S. Fish & Wildlife, Stuntzner Engineering and Forestry, Marsha Carr, Jan Wroncy

# WRITTEN PLAN FOR ROADSIDE SPRAY 2013 BENTON COUNTY

Landowner:	Fre
	P.O
	Lyc

Freres Timber, Inc. P.O. Box 276 Lyons, OR 97358 503-859-2121

Operator: Washburn Contract Services, Inc. P.O. Box 760 Dallas, OR 97338 503-831-1593

## Part 1: Protected Resources

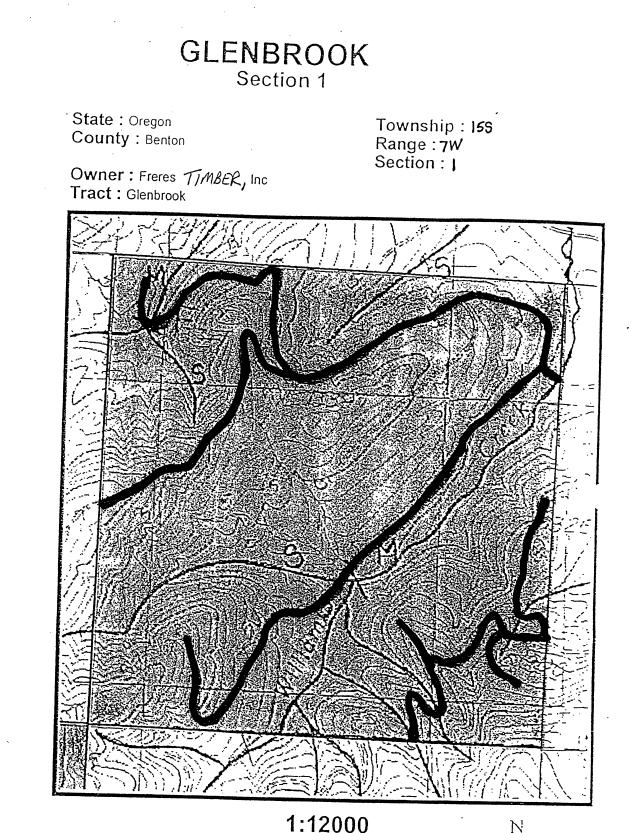
Large, Medium, and Small Fish and Non-Fish streams located on Freres Lands in Benton County. Included are Williams Creek, Coleman Creek, and other creeks or water within the operations area.

### Part 2: Operations

The herbicides will be applied using a ground-based, truck-mounted spray rig and limited to the roadside right-of-ways. The streams will be buffered with a ten foot no spray strip along both sides of the water, marked with flagging prior to operations commencing. The herbicides used will include Forestry Garlon XRT; Accord XRT II; Element 4; Opensight; MSO and surfactants; all will be applied at label rates per acre. The carrier will be water.

# Part 3: Practices:

All label limitations and restrictions will be followed. No chemical mixing or loading will occur within 100 feet of a Type F stream.



1:12000



:

: ک

4

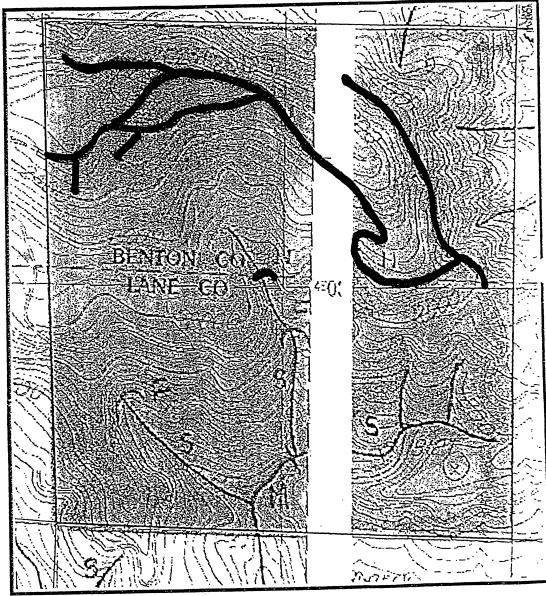


State: Oregon County: Benton,

8 ....

Township : **15S** Range : **7W** Section : **11** 

Owner : Freres TIMBER, Inc Tract : Glenbrook



1:12000

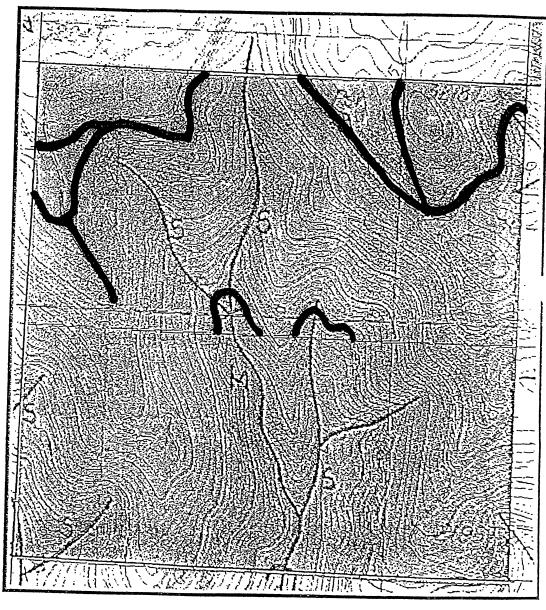


# GLENBROOK Section 9

State : Oregon County : Benton

\$ .....

Owner : Freres TIMBER, Inc Tract : Glenbrook Township : **155** Range :**7W** Section : **9** 



1:12000

N